Villa Heights Housing Project



Lot Layout





Before Pictures






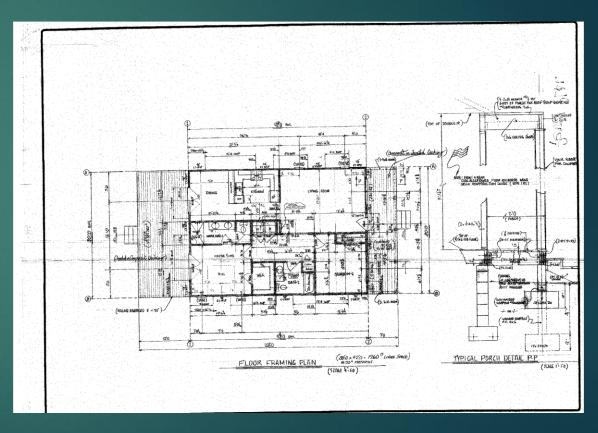




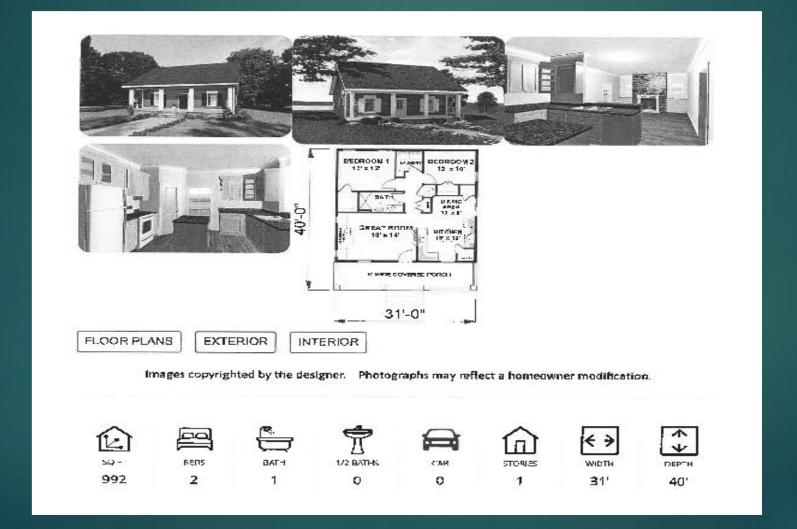
House Renderings








House Renderings





House Renderings





्रञ्ज 1,260 RELTS

3

5ATII

1/2 BATHS

€ CAR

E-CO-UES

← →

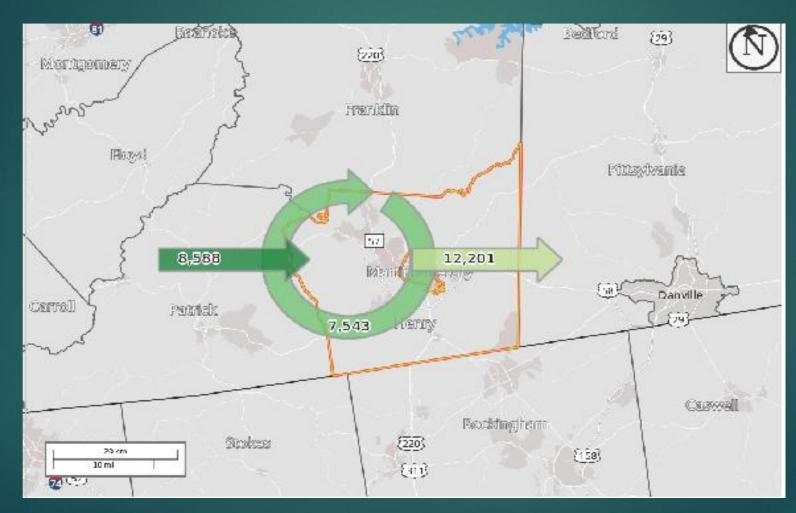
∨істн 46¹



36'



Why This Matters





Partners



- Henry County Invested \$228,000 for the acquisition and demolition of the dilapidated structures
- Virginia Housing Invested \$20,000 for the site planning and surveying
- West Piedmont Planning District Commission Holding ownership of lots
- Harvest Foundation Participating funder









Next Steps



- Surveying/identifying all 16 building lots
- ► Finalizing building plans
- Meet with contractors
- Estimates
 - ▶ Estimate packages for each house plan are available at our table.